Davison County Master Transportation Plan

Public Meeting and Open House

Davison County MASTER TRANSPORTATION PLAN







June 4, 2015





Introductions

- Study Partners
 - South Dakota Department of Transportation
 - Federal Highway Administration
 - Davison County
- Study Consultant
 - HR Green, Sioux Falls, SD
- Study Advisory Team
 - Davison County Commission
 - Davison County
 - City of Mitchell
 - South Dakota DOT



Study Objectives

- IDENTIFY transportation network issues and needs
- 2. DEVELOP feasible solutions to address current and forecasted issues and needs
 - PROMOTE a livable community
 - ENHANCE economic and social well-being
- CREATE final products for Davison County and the SDDOT
 - Recommended improvements
 - Guidance for implementation and reacting to future development



Study Timeline: Sept 2014 – July 2015





Purpose of Today's Meeting

- Provide an overview of findings and recommendations
- Establish need for prioritization
- Present the current County funding and future funding opportunities
- Seek input on recommendations, findings, priorities, and funding



Davison County Master Transportation Plan Highlights

Major Roads Plan
Preservation and Maintenance Plan
Bridge Plan
Proposed Projects







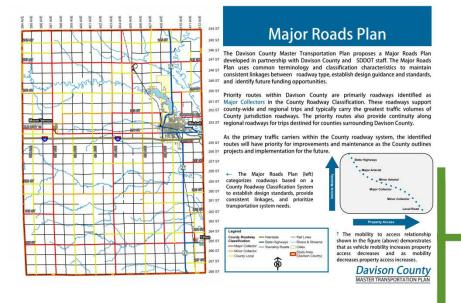




Master Transportation Plan Document

- Overview provided through meeting display boards
 - Located throughout room
 - Posted online for review

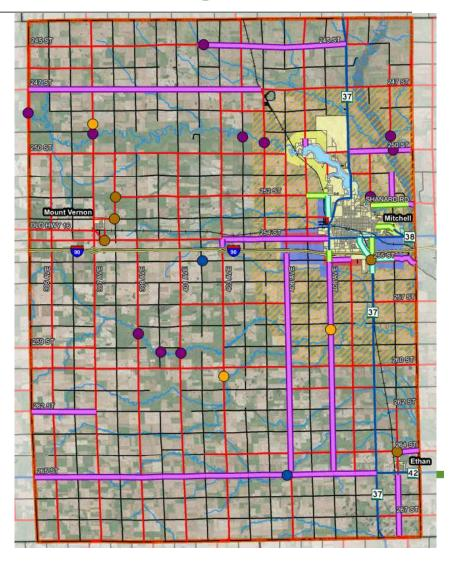






Stakeholder and Public Meetings #1

- Issues and Needs Map
- Transportation Survey Results
- Summary posted online

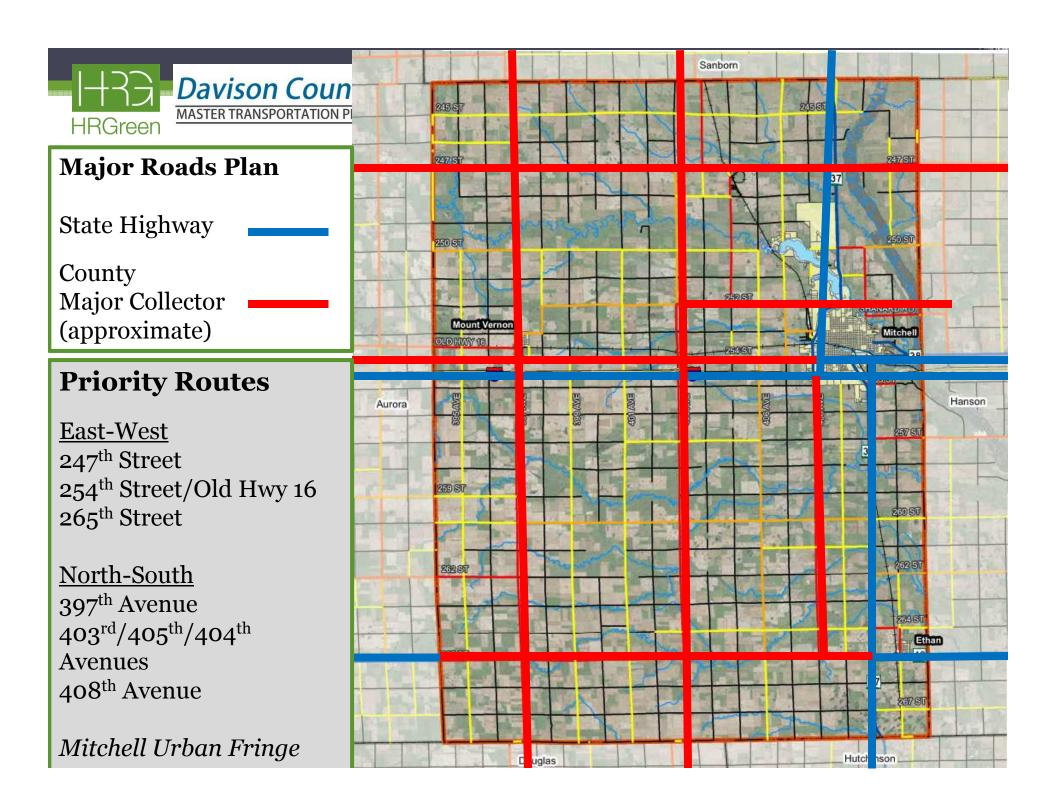




Priority Routes – Major Roads Plan

Recommendation: Establish Prioritized Routes

- Provides the Foundation for Assessment and Recommendations throughout the Plan
- Promote Connectivity and Continuity (Locally and Regionally)
- Prioritize Bridge Improvements
- Establish Basis for Land Access
- Establish Respective Design and Policy Guidelines





Roadway Preservation and Maintenance Plan

- Recommendation:
 Provide Systematic
 20-Year Planning of
 Current System
 - Mileage per surface
 - Last major investment
 - Last surface treatment
 - 20-Year segment costs

	Existing County System (miles)
Asphaltic Concrete	138
Blotter	35
Concrete (PCC)	6
Gravel	<u>153</u>
Total	332
2015 Annualized Cost	\$5,550,000



Bridge Plan

- Assessment of Existing Conditions
- 88 County-maintained bridges
 - 54 bridges are 50+ years old (of 124)
 - 27 bridges are less than 25 years old (of 124)

	Number of Bridges	Total Cost per Category (2015 \$)
Replacement	7	\$1,850,000
Approaching Replacement	15	\$5,210,00
Totals	22	\$7,060,000



Bridge Plan – Priority Rating System

- Recommendation: Provide a Systematic Priority Rating System for Bridge Replacement
 - Ensure flexibility to tailor approach and react to changing conditions
 - Does not indicate 'need' for immediate replacement
 - Does not supplant requirements for Federal funding
- Sufficiency Rating
- Traffic Volumes
- Detour Length
- Current Weight Restrictions

- Bridge Width
- Bridge Length
- Major Roads Plan Priority Route
- Key Industry/Traffic Generator Route

Priority Rating System:

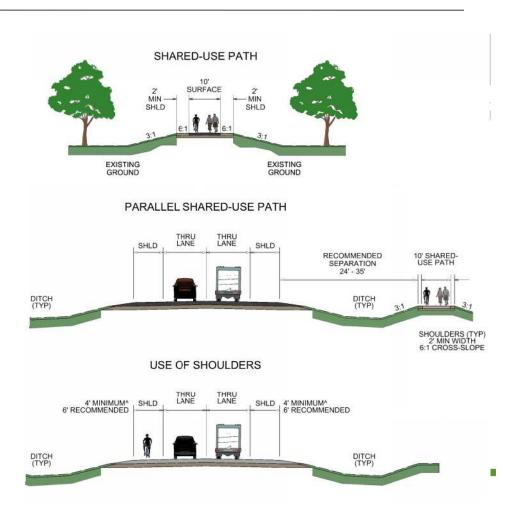
- 1. James River Bridge on 250th Street
- 2. Firesteel Creek Bridge on Foster Street



Multimodal Projects

- Recommendation:

 Facilitate Planning and
 Accommodation of Rural
 Multimodal Opportunities
- Includes:
 - Input from Palace City Pedalers
 - Establishment of Design Guidelines
 - Identification of Future Projects





Proposed Projects (47)

- Project Categories:
 - Intersections (10)
 - Roadway Segments (28)
 - Multimodal Network Enhancements (9)
 - System Management and Development Policy
 - Bridge Projects (Prioritized List)
- Prioritization
 - Short Term (0-10 years)
 - Medium Term (11-20 years)
 - Long Term (20+ years)

Will also be posted online for your review and comment!



Davison County Master Transportation Plan

Historical Budgets and Future Funding











Davison County Highway Budget

- 2013: \$2,991,456 (spent)
- 2014: \$2,893,904 (spent)
- 2015: \$3,247,965 (budget)
- Project and Materials Related Line Items:
 - \$1.47 \$1.87 million

1 mile of Asphaltic Concrete Overlay costs approximately \$185,000



Total Identified Needs – Existing Network

- Roadway Preservation and Maintenance
- Bridges
- Short Term Projects
- Annualized Road and Bridge Needs: \$7.6 million (2015 \$)



Road and Bridge Fund Revenue* (2014)

	2014 Revenue	
Wheel Tax	\$214,545	
Motor Vehicle Licenses	\$1,501,555	
Motor Fuel Tax	\$7,400	
Other	\$432,206	
General Fund Transfer	\$600,000	Identified Needer
Total	\$2,755,706	Identified Needs: \$7,600,000



2015 Transportation Funding Bill

- Effective April 1, 2015
- Additional Funding for Counties:
 - Direct (retained)
 - Local Government Highway and Bridge Fund
 - Local Bridge Improvement Grant (BIG) Fund
 - \$15 million/year
- 5-Year Plan for BIG Fund Eligibility



2015 Funding Bill Overview

- Wheel Tax
 - Increase from \$2 to \$5 per wheel
 - Increase number of wheels from 4 to 12
- Vehicle License Fees (Non-Commercial)
 - Fee increase of 20%
 - Increase for those over 20,000 pounds
- Property Tax Levy Option
 - Counties and Townships
- Motor Vehicle Fuel Tax
 - 22 to 28 cents per gallon
- Motor Vehicle Excise Tax <
 - Increase from 3% to 4%

State Highway Fund

County



Historic and Possible Revenue

	2014 Revenue	Estimate with Fee Increases
Wheel Tax	\$214,545	+ \$340,000
Motor Vehicle Licenses	\$1,501,555	+ \$300,000
Motor Fuel Tax	\$7,400	-
Other	\$432,206	-
Property Tax Levy	\$0	Not established
County Sales Tax	\$0	Not established
General Fund Transfer	\$600,000	-
Total	\$2,755,706	+ \$640,000*



So, What Does This All Mean?

- Current system is likely not sustainable at current funding
- County has done a good job to date, but roadway construction costs have significantly increased over previous decade
 - 7-20% per year in last five years
- Effects of major projects and limited funding are likely going to be felt soon:
 - Bridges (i.e. James River Bridge)
 - Historically paved roadways (i.e. 397th Avenue)

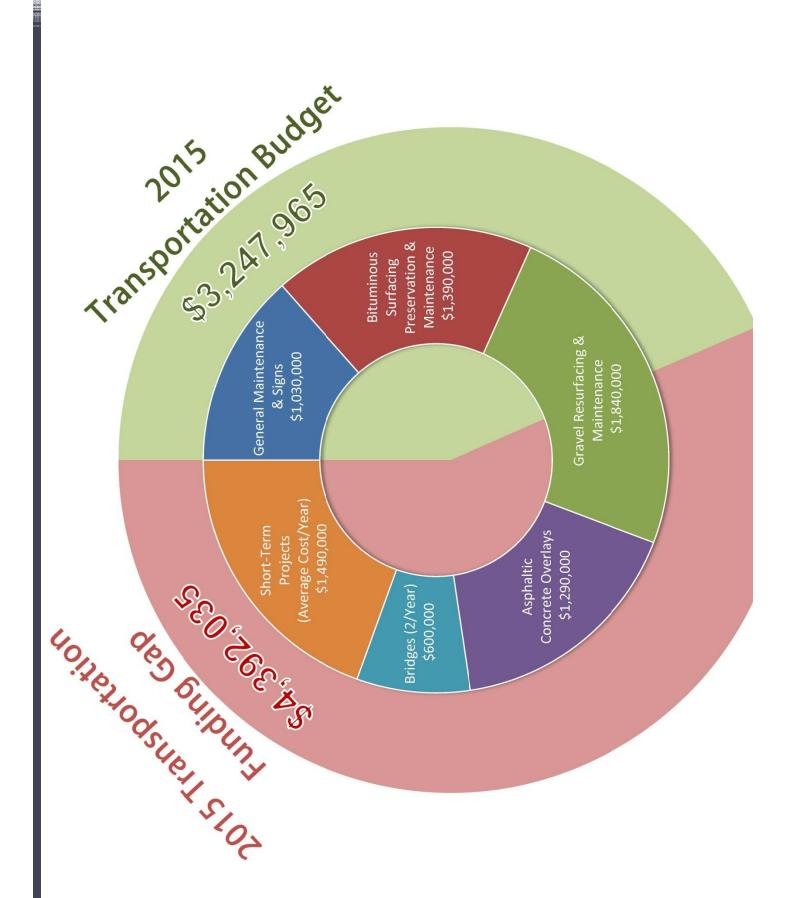


Your contribution today...

Help us fine-tune the priorities and projects for Davison County

- Major Roads Plan Approach and Routes
- Selection and Prioritization of Projects
- Priorities for Roadways and Bridges







Evaluated Surfacing Changes (miles)

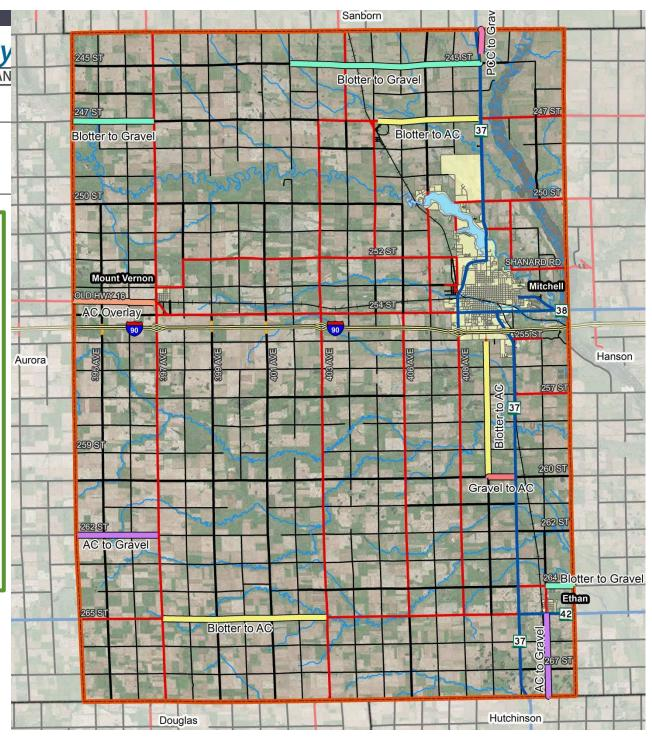
AC to Gravel: 6

Blotter to Gravel: 11

Gravel to AC: 1

Blotter to AC: 15

AC Overlay (PCC): 3





Thank You!

Project Website:

www.davisoncounty.org/departments/highway-dept/

Please complete a comment form before leaving!

Public Meeting Comment Period Open Through June 19, 2015